<u>Source Document Log</u> Source Document Discrepancy Log (Over)

٠.


Drain:_ RENJER

Image:	#	Main/Arm Name REALER	Document Name	Document ID	Info From Document
myland bruind map 5-7-1981 The Sizes, Length		-	SURVEYON'S REPORT	8-31-1981	
			MYLAR BRIAN MAR		TILE SIZES, LENGTHS

Drain: <u>Renaler</u>	Drain #: 130
Improvement/Arm:	Diam #: <u>780</u>
Operator: J. LIVINGSTON	Date: 5-27-04
Drain Classification: Urban/Rural Yo	ear Installed: <u>/98/</u>

GIS Drain Input Checklist


- Pull Source Documents for Scanning
- Digitize & Attribute Tile Drains
- Digitize & Attribute Storm Drains
- Digitize & Attribute SSD
- Digitize & Attribute Open Ditch
- Stamp Plans
- Sum drain lengths & Validate
- Enter Improvements into Posse
- Enter Drain Age into Posse
- Sum drain length for Watershed in Posse
- Check Database entries for errors



<u>Gasb 34 Footages for Historical Cost</u> <u>Drain Length Log</u>

Drain-Improvement: RENAER

		Length	Length	longth	S ANNE MAD	needologie
Drain Type:	Size:		(DB Query)	Length Reconcile	Price:	Cost:
TILE	84	650	1.50'		2:=/if	1300-
	10"	850'	850'		3=14	2550
	12"	1500	1500		4:=/if	6000.00
·····						· · ·
OPEN DITCH		300	300		19:55/14	5శథక∙≃
	_					
					•	
······································						
	Sum:	3300'	33eo'			15,715
inal Report:						
Comments:		r				•
onments.						. •
					· · · · · · · · · · · · · · · · · · ·	
······	······································	······································			· · · · · · · · · · · · · · · · · · ·	· · · · · ·
		· · · · · · · · · · · · · · · · · · ·			<u>-</u>	
•						



TO: Hamilton County Drainage Board

RE: Renner Drain Petition

Upon recieving the above named petition I made a personal inspection of the lands described in the petition and at this time present to the Board my preliminary report.

Upon inspection of the lands involved, I found that drainage can best be provided by the construction of a ditch beginning approximately 1250 feet West of the North East corner of the North East quarter of Section 29, Township 19 North, Range 6 East. thence running in a Southwesterly direction to a point approximately 2300 feet West and 1300 feet South of the afore mentioned North East corner.


I also believe that (1) the proposed improvement is practicable; (2) the proposed improvement will improve the public health, benefit a public highway in the county and be of public utility; and (3) the costs, damages and expenses of the proposed improvement will probably be less than the benefits which will result to owners of lands likely to be benefited.

The Drainage Shed extends into Madison County, Indiana and a copy of the petition and drainage assessment roll has been sent to the Drainage Board in TareponditethemSuppersonthof of said mounty, Surveyor's Office; One Hamilton Co. Square, Ste. 188, Noblesville, In 46060 Also I found that the petition describes at least 3/4 th of the land area involved. The petition has been signed by approximately 36% of the land owners.

Sincerely,

Kenton C. Ward- County Surveyor

KCW/no



TO: Hamilton County Drainage Board

RE: Renner Drain

On August 10, 1981 I made a final inspection on the Renner Drain constructed by Taylor Excavating. At this time I found the drain to be completed and in an acceptable condition.

Attached are waivers from Mr. Charles Barr and Mr. & Mrs. Jerry Whitaker releasing Taylor Excavating from disposing of the clearing debris.


At this time 85% of the contract price of \$14,595.00 has been paid. The claim for this in the amount of \$12,405.75 was submitted on June 9, 1981. The 15% retainer in the amount of \$2189.25 will be submitted in September for payment on October 5, 1981. Also a claim for extrass such as gravel for road fill, catch basin and a french drain and fence repair. This amounts to \$537.82.

The estimated cost for this work was \$20,701.64. This then leaves \$5568.82 of unused assessment. I suggest to the Board that the assessments be reduced approximately 25% and the remaining \$393.40 be placed in the maintenance fund. Attached is a assessment roll showing the revised costs.

ton I. Wal -

KCW/no

Kenton C. Ward-County Surveyor



TO: Hamilton County Drainage Board

RE: Renner Drain

Attached are plans for the proposed Renner Drain along with an assessment roll.

The cost estimate for the proposed drain has been figured at\$20,810.00. There are approximately 127.31 acres within the drainage shed. The cost per acre for construction of this project will be \$163.46. A maintenance assessment for the drain should also be established at this time. A \$2.00 per acre assessment would generate \$272.34 per year for maintenance.

Since 30 acres are assessed from Madison County I have sent a request for waiver of a Joint Board on this particular project.

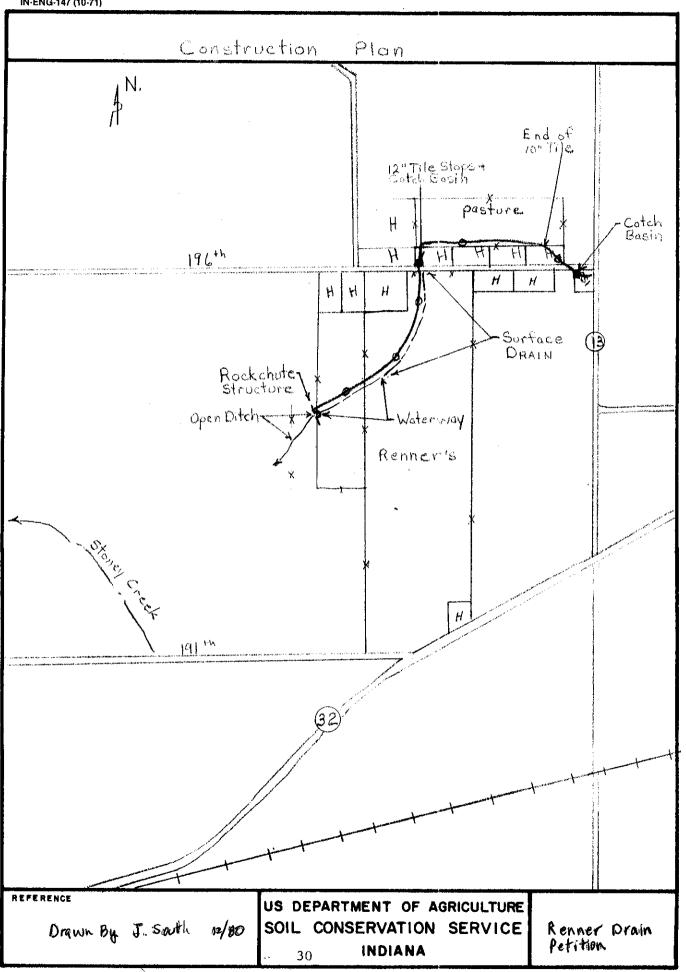
At this time I would like the Board to set a hearing date for April 6, 1981 for this proposed drain.


Tom C. War

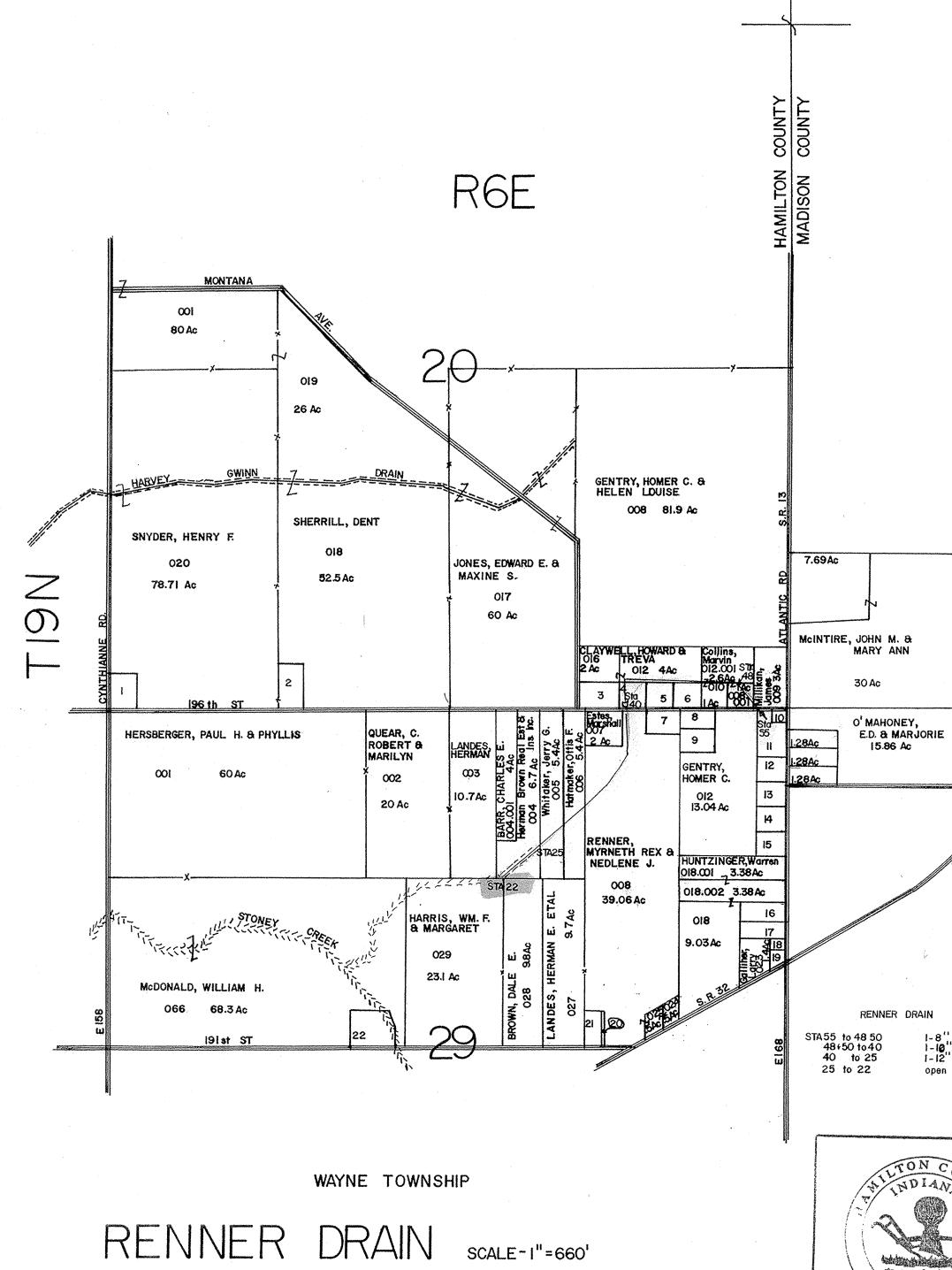
KCW/no

Kenton C. Ward-COunty Surveyor


IN-ENG-147 (10-71)







This copy printed from the Digital Archive of the Hamilton County Surveyor's Office; One Hamilton Co. Square, Ste. 188, Noblesville, In 46060



SMALL TRACTS

1234567	HUNT, WILLIAM F. & RITA KAY SHUPE, DONALD W. & ROSEANN P. PURCIFUL, CHARLES E. & JULIANN PURCIFUL, CHARLES E. HENNIS, ETHEL STEPHENSON, EUGENE & MARJORIE RENNER, MARY ESTHER	08-29-00-00-00 00 00 00 00 00 00 00 00 00 00	18.001 1 15 1 14 1 13 1 10 13 12.001 14 13 12.001 14 13 12.001 15 015 015 015 015 015 015 0	20000000000000000000000000000000000000
18 19 20 21 22	SMITH, MARTHA ELKINS, FRANK W. & LAVON SHERRILL, THOMAS L. & CAROL		022 008.001 026 0 63	.50 .04 .77 1.70

INDEX

ROAD	
TILE DRAIN - NATURAL DRA PRIVATE DRA APPROX DRAIN	IN mentioned operations and an and an and an an an and a
APPROX. DRAIN CATCH BASIN HEADWALL AERIAL PHOTO	

PREPARED BY:

JANET M. GUFFEY MAY 7, 1981

APPROVED BY:

HAMILTON CO. SURVEYOR

ON COUNT	This information was gathered for input into the Hamilton County Geographical Information System. This document is considered an official record of the GIS.
	Entry Date: 5-27-04
8 2 3	Entered by:
na na sa sa manga na pangang na pang na	

I-8'', tile I-10''' I-12'' ... open